

Gold Exploration Update

Date: 27th November 2024 ACN: 126 741 259 ASX Code: KGD

Highlights

- Numerous shallow gold prospects advance Kula towards resource drilling at Mt Palmer
- Includes:
 - Bryant: 4m @ 3.02g/t gold from 18m, 7m @ 3g/t gold from 15m open along strike and depth, resource drilling Q1 2025
 - El Dorado: 6m @ 8.3g/t gold from 28m
 - Meiers Find: 600m geochemistry anomaly and 1m @ 15.4g/t gold from 36m
 - Mt Palmer East Prospect 3m @ 9.1g/t gold from 86m (incl 1m @ 102g/t gold) end of hole- open all directions
- Entire 10km greenstone belt owned-new targets in generation

Kula Gold Limited ("Kula" or "the Company") reports an exploration update at the Company's 51% and earning to 80% Mt Palmer Gold Mine located near Marvel Loch WA in the Southern Cross Goldfields.

Kula's Managing Director Ric Dawson comments: "Amidst a robust global gold market, Kula is advancing its high-grade gold assets towards maiden resources along the Mt Palmer greenstone belt.

We have a substantial land package in the right geological setting with multiple priority targets that warrant testing. The region is host to multiple major high-grade gold deposits and our tenure adjoins the greenstone belt which hosts the historical >3.0Moz Marvel Loch and is directly along strike from the historical >2.0Moz Yilgarn Star, both held by Barto Mining.

With multiple gold exploration work streams now underway, we look forward to providing updates on both the Mt Palmer Gold Mine potential and the initial drilling programme across high priority regional targets in the near future."



Suite 2, 20 Howard Street, Perth WA 6000 PO Box Z5207, St Georges Tce, Perth WA 6831 Telephone: +61 8 6144 0592 Email: cosec@kulagold.com.au **www.kulagold.com.au** Kula Gold Limited ACN 126 741 259

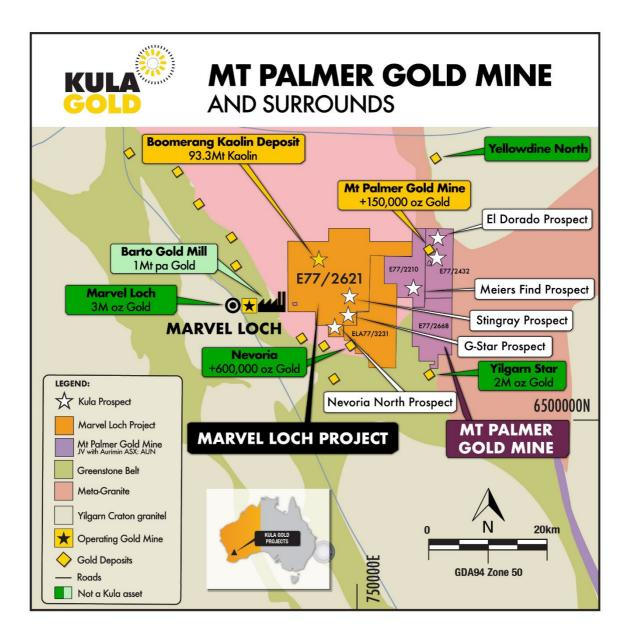


Figure 1: Kula's Marvel Loch Prospects (refer Appendix A).

Mt Palmer Gold Mine

The mine produced over 150,000 ounces of gold at 15.9 g/t in the period 1934 to 1944 and is north of the Nevoria Gold Mine (+600,000 ounces of gold), east of the circa 3 million ounce Marvel Loch Gold Mine. The mine closed in part due to World War 2 when the miners left to join the war and it never re-opened.

Since then, only seven diamond holes have been drilled below the old workings, two of which were by Kula this quarter. No old core is available, so Kula drilled two diamond HQ3 core holes in October 2024 for structural data on the fabulously rich old workings.

These were diamond tails for a total of 307.4m to extend the RC pre-collar holes 24MPKC001, and 24MPKC009. They were primarily key structural holes to start modelling the system, and unfortunately did not intersect resource grade gold. They do however provide valuable data for structural studies, which are required in these type of gold systems to understand the origin and formation of the rich lodes, for future discovery. SRK Consulting structural geology experts have completed their initial analysis, including core inspection pre-split, which Kula will build on. RQD testwork was also carried out on the core prior to cutting for geotechnical data for future use.



Figure 2: Mt Palmer Gold Mine recent diamond drilling programme – orientation, logging and preparation for assaying by Kula Team.

SRK Consulting's report indicate that the high-grade shoots were developed within stratabound veins on the limbs and closures of pre-existing folds. Individual lodes were mined over a strike length extending up to 200m and to depths of 155m below surface. The shoots are up to 10m wide and 30 to 70m long and were best developed in the Main and East Lodes.

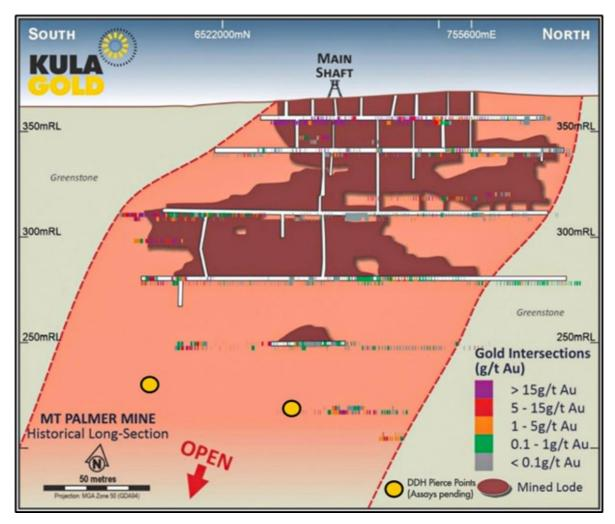


Figure 3. Mt Palmer Gold Mine-Historical Long Section with face samples. (refer Appendix B- drive plans ASX Release – Mt Palmer Gold Mine Acquisition & Placement, dated 31 May 2024)

Mt Palmer – Meiers Find Prospect

A new UFF soil programme has assessed the Meiers Find Prospect as having a 600m long gold anomaly and correlates with interpreted magnetic structures.

Historical drill results including YD-7 with an intersection of 1m @ 15.4g/t gold from 36m, 2m @ 1.7g/t gold from 30m and MFRC2009 with an intersection of 1m @1.7g/t gold from 33m.

The soil sampling programme combined with the drill results above provides a solid target for RC drilling for shallow gold resources.

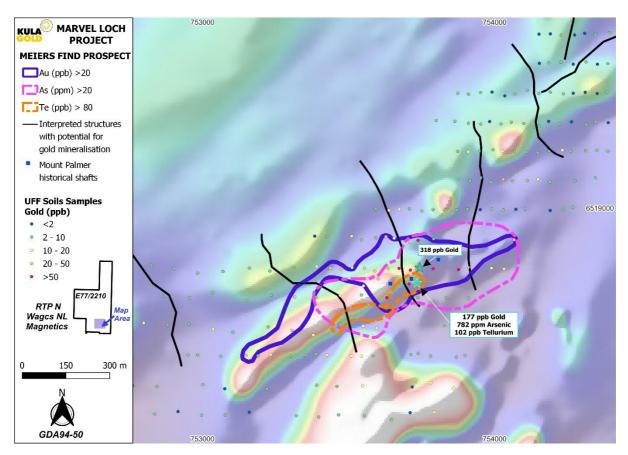


Figure 4. Mt Palmer Meiers Find Prospect with UFF programme over regional magnetics RTP_NW AGCS_NL with historic drill collars, soils and rock chips.

Further work is in progress for a RC drill program Q1 2025 across a number of the Mt Palmer prospects to move this project towards a maiden resource.

Further results will be reported in due course.

This release was authorised by the Managing Director

For Further Information, Contact:

Ric Dawson – Managing Director T: +61 8 6144 0592 <u>cosec@kulagold.com.au</u> <u>www.kulagold.com.au</u>

Competent Person Statement

The information in this announcement that relates to geology, exploration and visual estimates is based on, and fairly represents, information and supporting documentation compiled by Mr. Ric Dawson, a Competent Person who is a member of the Australian Institute of Mining and Metallurgy. Mr. Dawson is a Geology and Exploration Consultant who has been engaged by Kula Gold Limited and is a related party of the Company. Mr. Dawson has sufficient experience, which is relevant to the style of mineralisation, geology and type of deposit under consideration and to the activity being undertaken to qualify as a competent person under the 2012 edition of the Australiasian Code for Reporting Exploration Results, Mineral Resources and Ore Reserves (the 2012 JORC Code). This market announcement is issued with the prior written consent of Mr. Dawson as to the form and context in which the exploration results, visual estimates and the supporting documentation are presented in the market announcement. All drill results reported are drill widths unless otherwise noted.

References:

ASX Release (AUN) - Mt Palmer Exploration Update - 20 October 2021

ASX Release- Kula to Acquire Historic Mt Palmer Gold Mine & Placement- 31 May 2024

ASX Release- RC Drilling Commences at Historic Mt Palmer -17 July 2024

ASX Release -New Lode to 6.66g/t Gold in Shallow RC drilling- Mt Palmer 29 August 2024

ASX Release - Diamond core drilling commences at Mt Palmer Gold Mine-11 September 2024

ASX Release -Mt Palmer Gold Mine - El Dorado Prospect historical 6m @ 8.3g/t gold to follow up -26 September 2024

ASX Release- Mt Palmer Gold Mine- East Prospect -10 October 2024

BOOMERANG DEPOSIT

ASX Release - Boomerang Kaolin Deposit- Maiden JORC Resources - 20 July 2022

Kula Gold confirms that it is not aware of any new information or data that materially affects the information included in the original market announcements, and that all material assumptions and technical parameters underpinning the estimates in the relevant market announcements continue to apply and have not materially changed. The Company confirms that the form and context in which the Competent Persons findings are presented have not been materially modified from the original market announcements.

About the Company

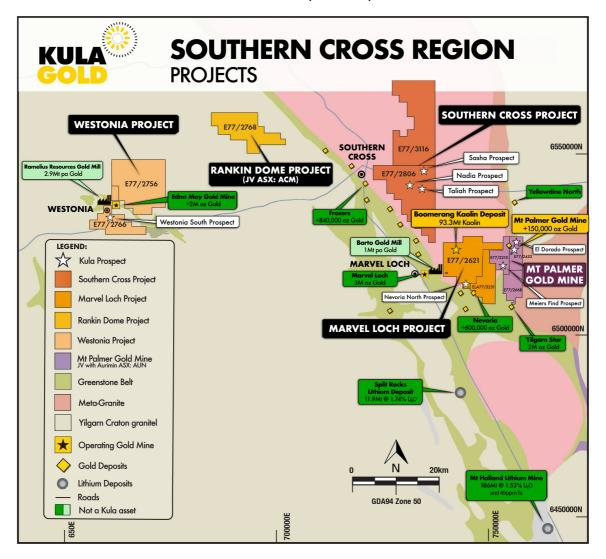
Kula Gold Limited (ASX: KGD) is a Western Australian mineral exploration company with expertise in the discovery of new mineral deposits in WA. The strategy is via large land positions and structural geological settings capable of hosting ~+1m oz gold or equivalent sized deposits including lithium.

The Company has a history of large resource discoveries with its foundation being the Woodlark Island Gold project in PNG, (+1m oz gold) which was subsequently joint ventured and sold to Geopacific Resources Limited (ASX: GPR).

Kula Gold's recent discovery was the large 93.3mt Boomerang Kaolin Deposit near Southern Cross, Western Australiamaiden resource annouced 20 July 2022. This project is in the economic study phase and moving to private equity funding or trade joint venture. The exploration team are busily working towards the next mineral discovery, potentially gold at Mt Palmer Gold Mine and region, and others near Edna May Gold Mine Westonia WA.

APPENDIX A:

Kula Gold's Marvel Loch, Southern Cross, Rankin Dome and Westonia Projects, location of regional gold mines (Edna May, Marvel Loch Mine, Nevoria Mine, Yellowdine North, Yilgarn Star, Split Rocks and Mt Holland Lithium Mine are not assets of Kula*) and pre-existing infrastructure. Update required



* Publicly available historical gold production or current resources of other parties:

Project
Marvel Loch
Nevoria
Yilgarn Star
Edna May
Mt Holland
Split Rocks
Frasers

Historic Production 3m oz 1905 -2019 600,000 oz 1917 -2013 +2m oz 1991 -2002 +2m oz 1911 – current Resource as stated Resource as stated +840,000 oz 1986 -1992

Past Production

St. Barbara Sons of Gwalia Gasgoyne Gold Westonia Mines Limited Wesfarmers Zenith Minerals Frasers Gold Mining

Current Owner

Barto Gold Mining Barto Gold Mining Barto Gold Mining Rameluis Resources Wesfarmers Zenith Minerals Barto Gold Mining

Section 1 Sampling Techniques and Data

Criteria	Commentary
Sampling techniques	Reverse Circulation Drilling
	 Reverse Circulation (RC) samples were collected at 1 metre and 4 metre compositr sample intervals directly from the RC drill rig using a cone splitter into number coded calico bags.
	 All samples are to submitted to Intertek Laboratories in Perth WA for initial sample preparation and analyses.
	 In samples were analysed for gold, platinum and palladium analysis to be completed by by fire assay with
	ICPOES finish
	• 4m composite samples were analysed for multi-element analysis to completed by Intertek Laboratories Perth
	WA using 4 acid digest with ICPMS finish.
	 Analysis is to completed for Au, Ag, Al, As, Ba, Be, Bi, Ca, Cd, Ce, Co, Cr, Cs, Cu, Dy, Er, Eu, Fe, Ga, Gd, Ge, Hf, Ho, In, K, La, Li,Lu, Mg, Mn, Mo, Na, Nb, Nd, Ni, P, Pb, Pr, Rb, Re, S, Sb, Sc, Se, Sm, Sn, Sr, Ta, Tb,
	Te, Th, Ti, Tm, U, V, W, Y, Yb, Zn, Zr.
	Diamond Drilling
	Drill core was marked was photographed on site or will be completed at Calt Mining Solutions
	 Drill core was marked was photographed on site or will be completed at Galt Mining Solutions Sample selection will be determined based upon lithological boundaries after structural logging has been
	completed by Kula technical Team
	• Other sampling data predates Kula and Aurumin Limited's involvement in the Mt Palmer Project. Data is
	sourced from past explorers' databases and historic reports, both open file project exploration history.
	Sampling methods used in the course of exploration at the Mt Palmer Project have included various forms of
	drilling and surface sampling.
	 Throughout the history of the project diamond (DD), Reverse circulation (RC), Aircore (AC), Rotary Air Blast (RAB) and auger (AG) drilling have been completed. Samples collected from these methods of drilling were
	core samples and drill cuttings
	• Specific procedures for sampling of historic samples have not been uniformly recorded or collated. Aurumin
	was and now Kula will be in the process of assembling all related information.
	• For information on these drillholes refer to WAMEX files A20802, A23563, A25563, A27939, A30230, A35503,
	A40618, A41005, A41475, A44954, A47916, A48438, A59707, A60280, A85740, A90203, A97006, A41476. Holes drilled in the 1930s and 1940s have had information compiled from a variety of reports and plans created
	by Yellowdine Gold Development Ltd. at the time of mining. Information for several holes drilled by Reynolds
	Yilgarn Gold Operations is sourced from a company report not available through WAMEX.
Drilling techniques	Reverse Circulation drilling performed, where reverse circulation drilling techniques are employed holes are
	drilled from surface using 150mm face sampling hammers (drill bits). Stabilizers have been used to reduce
	hole drift. Each RC hole was surveyed at the collar, every 30m downhole and at final hole depth.
	 Diamond drilling HQ triple tube diamond core (to maximise recovery) was drilled via a KWL 1600 truck diamond rig. Several
	drill bit types were utilized depending on rock or clay conditions including diamond, tungsten and specially
	adapted finger bits for this program.
	Historical drilling has occurred using a variety of drill rigs over a variety of exploration phases since the
	1930s; DD, RC, AC, RAB and auger have been used. Not all specifics of the drilling are currently known and
Drill sample recovery	 work to compile this information is ongoing. RC chips were collected at 1m intervals in plastic bags directly from the rig mounted cyclone sample splitter.
Drm sample recovery	• Sample were laid out on the ground in neatly ordered rows of 10m runs. Visual estimates of the volume
	recovered for each 1m sample were monitored by the supervising geologist. The sampling methodology
	remained consistent throughout the drilling program and reflects industry best practice.
	Diamond drilling
	 Drill core recovered length was measured whilst still in the split after removal from the core barrel. Core recovery was maximized by using minimal flow rate heavy drill fluids combined with short runs down to 20cm
	when needed.
	• Core recovery was +95% overall with the vast majority of drill runs achieving 100% recovery. Intervals where
	core loss did occur were generally restricted to partial losses within short runs of 20cm.
	Historical drill sample recovery is not uniformly recorded over the project life.
	 Kula will proceed to assembling sample recovery information and cannot make any judgement on representivity at this stage.
Logging	 At the time of collection, the Kula sample crew records relevant data for each sample in a field ledger against
-~99'''9	 At the time of collection, the kina sample crew records relevant data for each sample in a field redger against the SampleID. Quantitative data collected includes coordinates, project, prospect, date sampled, sample type,
	sample method and sample category (distinguishing primary and duplicate samples), sample depth, sample
	weight and a record of the people on the sampling crew. Qualitative data recorded includes sample hue/colour,
	moisture content along with any comments or geological observations that may assist in later interpretation of
	 results. RC drill chips were sieved from each of the 1m drill spoils laid out on the ground at the rig site. A representative
	sample of each metre drilled was collected in plastic chip trays as a permanent record. Each chip tray was
	marked with the relevant hole number and interval depths. Each tray was photographed using digital cameras.
	Detailed geological logging of all RC drill chips was completed at the drill site during the course of drilling by
	the supervising geologist for the entirety of each hole. Logging typically recorded regolith, weathering, colour,
	 lithology, alteration, veining, mineralogy and mineralisation. RC logging is qualitative. No Resource Estimation work, Mining Studies or Metallurgical Studies are currently
	RC logging is qualitative. No Resource Estimation work, mining Studies or Metallurgical Studies are currently underway given the early stage of exploration.
	 Diamond logging
	 Each core segment was individually logged by a Kula geologist at the time of drilling.
	All historical drilling throughout the project life appears to have been supervised and geologically logged by a
	geologist at the time of drilling.

Criteria	Commentary					
	Aurumin has been involved in the process of capturing geological logging information through a process of					
	data entry using scanned logging sheets.					
Cub compliant	Logging has been qualitative in nature. The compliant method determined expressions for the nature and style of compliant being undertaken.					
Sub-sampling	 The sampling methodology is deemed appropriate for the nature and style of sampling being undertaken. Sample size is considered appropriate for the grain size of the sample medium. 					
techniques and sample preparation	 Sample size is considered appropriate for the grain size of the sample medium. Sample representivity: 					
sample preparation	 Reverse circulation drill samples were collected every 1m in numbered calico bags at the rig via a rig mounted 					
	cyclone sample splitter. 4m composite samples were collected in numbered calico bags from the drill spoils					
	using the pvc spear technique. Standards, blanks and duplicates were inserted into the sample string at the					
	 rate of 1 in every 50 samples. All samples were delivered to Intertek laboratories in Perth WA for initial sample preparation and analyses. 					
	 All samples were delivered to interex laborationes in Petiti WA for initial sample preparation and analyses. Intertek provides its own internal QA/QC measures in addition to those employed by Kula Gold Ltd. Techniques 					
	employed at every stage of the process reflect industry best practices and are considered appropriate for this					
	type of exploration activity.					
	 Multi-element analysis was completed by Intertek Laboratories Perth WA using 4 acid digest with ICPMS finish; 					
	 and by fire assay with ICPOES finish. Analysis was completed for Au, Ag, Al, As, Ba, Be, Bi, Ca, Cd, Ce, Co, Cr, Cs, Cu, Dy, Er, Eu, Fe, Ga, Gd, 					
	Ge, Hf, Ho, In, K, La, Li, Lu, Mg, Mn, Mo, Na, Nb, Nd, Ni, P, Pb, Pr, Rb, Re, S, Sb, Sc, Se, Sm, Sn, Sr, Ta, Tb,					
	Te, Th, Ti, Tm, U, V, W, Y, Yb, Zn, Zr.					
	Diamond drilling samples are first being logged for structural information, once completed the core will be cut					
	in vertical half core with core orientation from original base marking on the HQ core and a Kula technical team					
	 will decide on appropriate subsampling Drill core samples were photographed on site in the core trays and then received at the Galt Mining Solutions 					
	 Drift cole samples were photographed on site in the core trays and then received at the Gait Minning Solutions facility. 					
	• No standards, blanks or duplicates were inserted in the field for the gold sampling on these initial holes.					
	 Aurumin has been in the process of assembling sampling and sub-sampling information. 					
A	It is assumed that industry standard practices were followed at the time of the work being completed.					
Quality of assay data	 The analytical method and procedure were as recommended by the laboratory for exploration and are appropriate at the time of undertaking 					
and laboratory tests	 appropriate at the time of undertaking. The laboratory inserts a range of standard samples in the sample sequence, the results of which are reported 					
	to the Company.					
	• The laboratory uses a series of control samples to calibrate the mass spectrometer and optical emission					
	spectrometer.					
	All analytical work was completed by an independent analytical laboratory.					
	 Diamond drilling – no assay results presented in this report Aurumin has been in the process of assembling quality control information. 					
	 It is assumed that industry standard practices were followed at the time of the work being completed. 					
Verification of	Results will be reviewed by two Kula contract staff Senior Geologist.					
sampling and	• Sample records were recorded in field ledgers at the time of sampling, which were then digitalized into					
assaying	spreadsheets by geologists or field assistants. The digital data is checked, spatially validated, and approved					
 by a Kula Senior Geologist prior to submission for loading into the database. Independent data specialists use automated algorithms to load the data from the spread 						
	SharePoint-hosted database, accessible by Kula geologists in read only format.					
	Independent data specialists upload all assay results to the database directly from the results file received					
	from the lab.					
	No adjustments have been made to the data.					
	 Diamond drilling- no assay results presented in this report Historical data entry procedures have varied over the project life and with differing explorers. 					
	 The majority of primary data was captured and reported on paper. 					
	Aurumin had captured information through a process of data entry.					
	Significant intersections are part of a data set that include multiple holes and drilling from multiple previous					
	operators. Currently, there is no indication that any single data set is not in line with other datasets					
	 All data was stored by Aurumin and backed up to a cloudbased storage system. The database is tended by a single database administrator. 					
	 No adjustments were introduced to the analytical data. 					
Location of data	• The location of each RC collar site is determined to an accuracy of ±3m using a handheld Garmin GPS.					
points	Subsequently the locations have been surveyed by an independent survey contractor to an accuracy of					
	±0.01m using a Global Navigation Satellite System (GNSS)					
	 Two historic local grids (one imperial and one metric) have been used over the Mt Palmer mine site area and multiple other local grids have been used at prospects away from the mine site area 					
	 Grid transformations have been calculated by Aurumin and Mine Survey Plus. 					
	Topography over the mine site has been generated through drone surveys while the greater project area uses					
	SRTM data.					
D. (The grid system used is GDA94/MGA94 Zone 50.					
Data spacing and	 Data spacing of holes reported is variable according to target and varies from widely spaced preliminary exploration work to targeted exploration work 					
distribution	 exploration work to targeted exploration work. No Resources or Ore Reserve estimations are presented. 					
Orientation of data in	 Drilling was undertaken orthogonal to strike where possible in order to provide representive sampling. 					
relation to geological	 Drining was undertaken orthogonal to strike where possible in order to provide representive sampling. The orientation of the drilling is considered not to have introduced any sampling bias. 					
structure	 Potential mineralisation at Mt Palmer is considered to strike in a northly direction in the same direction as the 					
	fabric of the amphibolite and thin BIFs present. Dip is considered to be subvertical.					
	 To accurately sample this Aurumin drillholes were oriented perpendicular to the interpreted strike of any maturatic provide the same share of 55% to 20%. 					
	potential mineralisation. Holes were given a design dip of -55° to 60°.					
	 Historical drilling was orientated by the explorers of the time to best target the mineralisation as understood at the time of drilling 					
	 No sampling bias from the orientation of the historical drilling is believed to exist. 					

Criteria	Commentary
Sample security	 RC samples were collected at the drill site in pre-numbered calico bags which are then placed in polweave sacks and secured using cable ties. Polweave sacks are then loaded into either clearly labelled 1t Bulka Bags secured with draw string and cable ties for freight forwarding or delivered directly to Intertek Perth via Kula Gold Staff. Chain of custody for samples was managed at all times by Kula Gold personnel including transport from site to delivery at Intertek's Perth Laboratory facility located in Maddington. Diamond drilling core was collected at the drill site and placed in pre-numbered core trays which are then placed in a trailer and secured using metal cable tiedowns. These core trays were transported to Great Eastern Freightlines, Southern Cross then loaded for freight forwarding directly to Galt Mining Solutions Perth. Chain of custody for samples was managed at all times by Kula Gold personnel with transport from site to delivery at Great Eastern Freightlines facility located in Southern Cross. Historical sample arrangements are unknown but are considered likely to be in line with industry standards and to be low risk.
Audits or reviews	No audits or reviews have been completed to date.Industry standard techniques are applied at every stage of the exploration process.

Section 2 Reporting of Exploration Results (Criteria listed in the preceding section also apply to this section.)

Criteria	Commentary
Mineral tenement and land tenure status	• The Mt Palmer Prospect is located on granted tenements M77/0406, E77/2210, E77/2668, and E77/2423
	• These tenements were wholly owned by Aurumin and are now subject to the Terms of the joint venture agreement with Kula holding equity 51%, Aurumin ((AUN) 49% and AUN diluting as detailed in the ASX release date 31 May 2024.
	• The project is in the Yilgarn Shire, approximately 40 kilometres south-east of Southern Cross in Western Australia.
	• No impediments are known at the time of reporting.
Exploration done by other parties	• Exploration at the Mt Palmer Project was largely started in the 1930s with the discovery of the Mt Palmer mine (Palmer's Find). The mine and surrounds were developed and actively explored until its closure in 1944.
	• Little gold exploration occurred until the late 1970s when some small scale mining resumed at Mt Palmer. Exploration has periodically occurred since this time in the areas surrounding the mine and further afield with multiple companies, including Delta Gold, Julia Mines, Ivanhoe Mining, Broken Hill Metals NL, Reynolds Yilgarn Gold and Sons of Gwalia, active until the mid-1990s. Exploration at this time included drilling, costeaning and surface sampling.
	• Exploration since this period has been smaller scale and has included surface sampling, resampling historic costeans and minor drilling
	• Aurumin has been active in the area since 2021.Previous exploration was assessed in the Independent Geological Report by Sahara Natural Resources and published in the Aurumin IPO prospectus.
	• For information on previous exploration done by other parties refer to WAMEX files A20802, A23563, A25563, A27939, A30230, A35503, A40618, A41005, A41475, A44954, A47916, A48438, A59707, A60280, A85740, A90203, A97006, A41476.
Geology	 Regionally there are two main styles of gold mineralisation; the primary style being shear hosted and the second style comprising mineralisation in the fold hinges of BIFs and greenstones. Shear hosted gold mineralisation is located along lithological contacts within broad, ductile shear zones that are commonly wider than the mineralisation footprint and are generally associated within lenticular quartz reefs, quartz veining, and stringers within BIF/ultramafic contacts. The fold hinge hosted gold mineralisation has been observed to occur within veins formed from brittle deformation within tightly folded units.
	• Outcrop is generally limited within the area except for remnant BIF ridges.
Drill hole Information	Drillhole collar is provided within figures in this announcement.
Data aggregation methods	No metal equivalents were used.
Relationship between mineralisation widths	The mineralisation occurs within significant shear zones.
and intercept lengths	• All drillholes have been or will be positioned and drilled orthogonal to the mapped or interpreted strike of the targeted units of interest wherever possible in order to achieve intersections reflective of true widths.
Diagrams	Included within this announcement

Criteria	Commentary					
Balanced reporting	All relevant data discussed is provide in the report or in the Appendices.					
	 Results from the diamond drilling program most recently completed by Kula Gold will be provi available. 					
Other substantive exploration data	 Due to early stage of project, there is no other material is considered material for this announcement Geostatistics Table: 					
	UFF Soil	As ppm	Au ppb	Te ppb		
	samples = n	247	247	247		
	high	782	317	148		
	low	1.7	0.25	0.7		
	mean	16.2	13.2	41.5		
	median	5.6	5.2	40		
	standard deviation	58	32	19		
Further work	 Compiling and reinterpretation of geologic UFF soil infill programme continues, and months to the north and south of the exist 	a planned RC drilling	is proposed to	be engaged ov	er the coming	

APPENDIX C: RC/Diamond drill locations

Hole ID	Easting	Northing	AHDRL	DIP	AZIMUTH	DEPTH (m)
	MGA94	MGA94		(at last reading)		
24MPDD001	755520.66	6522002.757	363.677	-70	109	251.6*
24MPDD002	755505.25	6522054.058	370.196	-66.5	98	267.7*
MPRC078 [#]	755395.9	6521596.0	360	-60	100	70
YD-7 [#]	753686.0	6518739.0	373.0	-60	335	68
YD-15 [#]	756155.0	6524086.0	369.0	-60	100	45
MFRC2009 [#]	753668.4	6518723.6	374.3	-60	328	96

*RC with Diamond drill 'tails' now drilled to planned depths.